thurrock.gov.uk

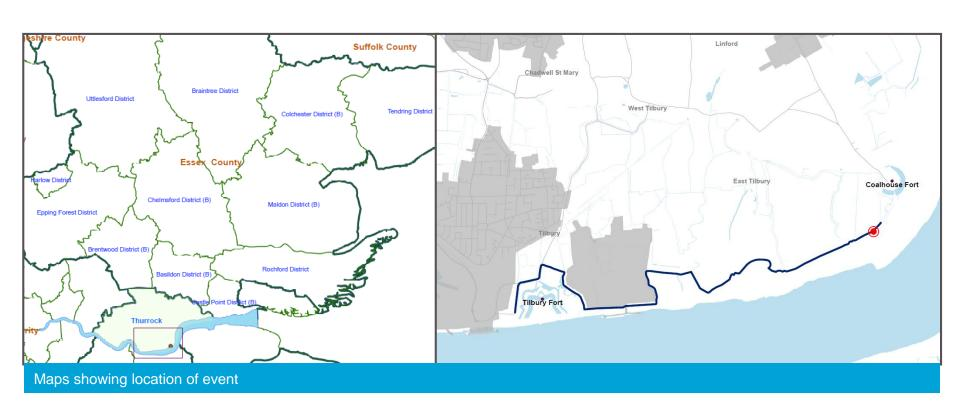
River Thames Overtopping in Thurrock, September 2019

Essex Flood
Partnership Board,
Essex County Council


Thursday 30 January 2020




Location – Two Forts Way near Coalhouse Fort, East Tilbury, Thurrock



Typical Appearance of Site



Impact of Overtopping



View of raised Thames water levels on Tuesday 01 October 2019



View of damage mitigation following overtopping on Monday 30 September 2019

Key Infrastructure



